



#### STATE HIGHWAY (SH) 78 (GARLAND RD/EAST GRAND AVE) AT GASTON AVENUE INTERSECTION IMPROVEMENTS

DALLAS COUNTY, TEXAS CSJ 0009-02-067

Public Meeting (Open House) - 6:00 p.m. – 8:00 p.m. Dallas Arboretum – Rosine Hall 8525 Garland Road, Dallas, Texas

January 18, 2018



The environmental review, consultation, and other actions required by applicable Federal environmental laws for this project are being, or have been, carried-out by TxDOT pursuant to 23 U.S.C. 327 and a Memorandum of Understanding dated December 16, 2014, and executed by FHWA and TxDOT.



The objective of this meeting is to present in-progress project information, provide an update from previously conducted public outreach efforts, and receive public comment on the *SH 78 (Garland Road/East Grand Avenue) at Gaston Avenue Intersection Improvement Project.* 

WE WELCOME AND VALUE YOUR INPUT.

### **Project Location Map**





SH 78 (Garland Rd/E Grand Avenue) at Gaston Ave Intersection Improvements



**Limits:** Intersection of SH 78 (Garland Road/East Grand Avenue) at Gaston Avenue

- Length: Approximately 1.2 miles
- **Proposed Improvements:**
- Reconfigure a busy intersection
- Widen the existing bridges
- Adding bicycle and pedestrian accommodations



# **Project Needs**

- Improve pedestrian safety
- Improve traffic operations
- Address current and projected traffic demands
- Address facility deficiencies
- Improve incident management and emergency response

# **Project Goals**

- Improve mobility
- Minimize potential right-of-way impacts
- Minimize potential environmental impacts
- Enhance corridor aesthetics



# **Project Background**

- August 2015
  - State Representatives Eric Johnson & Kenneth Sheets requested TxDOT to conduct a feasibility study for SH 78 @ Gaston Avenue
  - Focus on permanent improvements, including sidewalks and bicycle/pedestrian accommodations

## **Stakeholder Meeting**

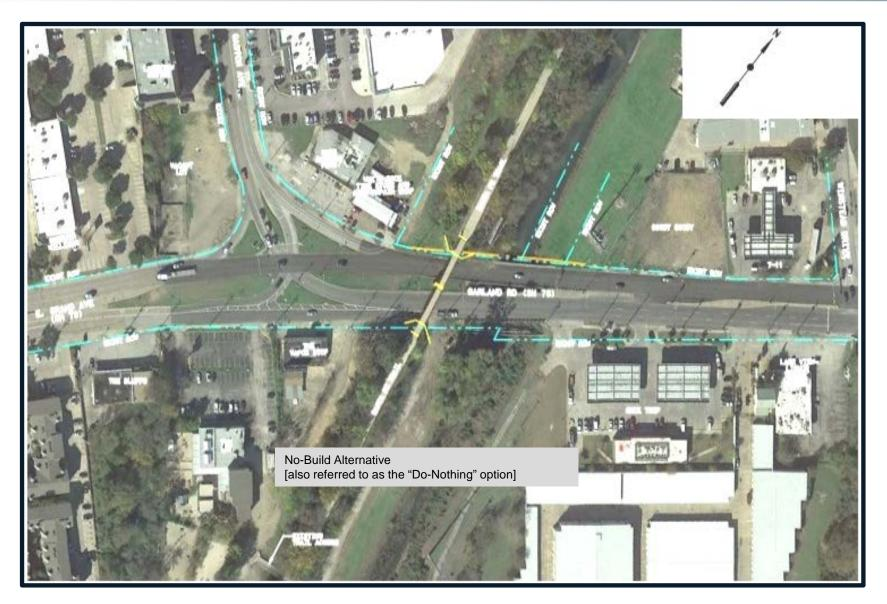
- May 16, 2016 Samuell Grand Recreational Center
  - Requested stakeholder input on project study
  - Group Work Sessions used to determine stakeholder concerns, ideas, and suggestions for intersection improvements

## Meetings with Affected Property Owners (MAPO)/ Stakeholder Meetings

- September 7, 2016 Mount Auburn Elementary School
  - Presented potential project concept alternatives (6) to solicit public comments, including No-Build/"Do Nothing" alternative
  - Comments received were taken into consideration in selection of a preferred alternative to be presented in the fall/winter of 2016
- December 12, 2016 Mount Auburn Elementary School
  - Present the selected alternative and solicit comments
  - Comments received were considered as TxDOT moves forward to the schematic phase of the project

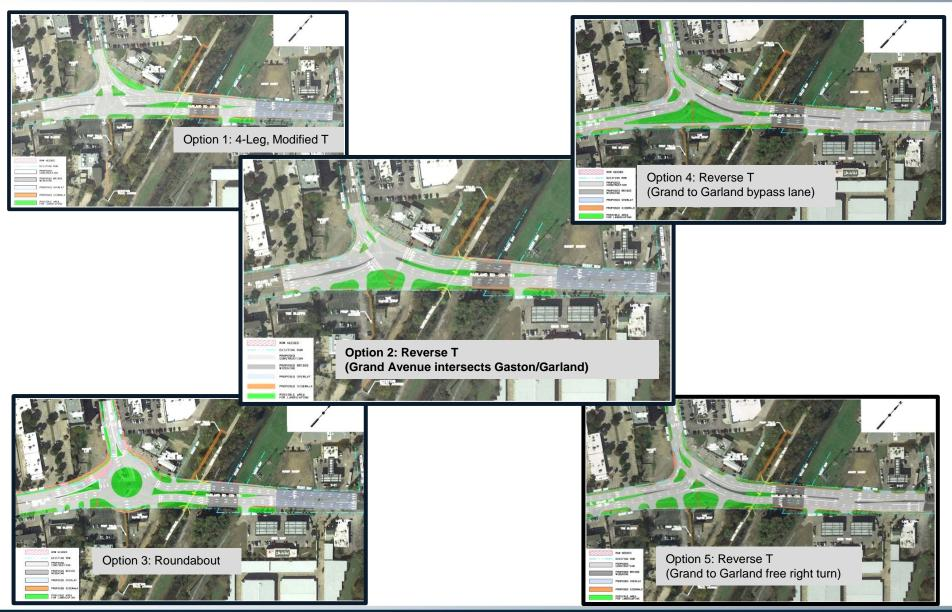
#### Public Involvement Efforts – No-Build Alternative





#### **Public Involvement Efforts – Build Alternatives**





SH 78 (Garland Rd/E Grand Avenue) at Gaston Ave Intersection Improvements



# **Build Alternative Moving Forward** (Option 2)

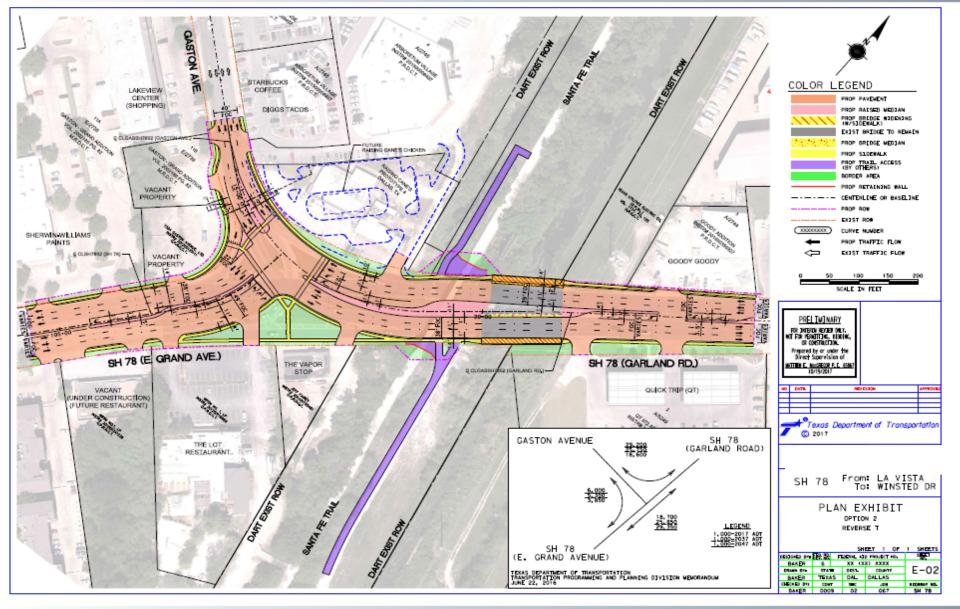
- Based on verbal/written comments during December 12, 2016, MAPO/Stakeholder meeting, Option 2 moved forward for further evaluation/refinement
- Conceptual (line-type) drawing for Option 2 (see next side and presented on the schematic tables) for your review/comment
- TxDOT will consider comments received tonight as the project moves forward with schematic phase of project



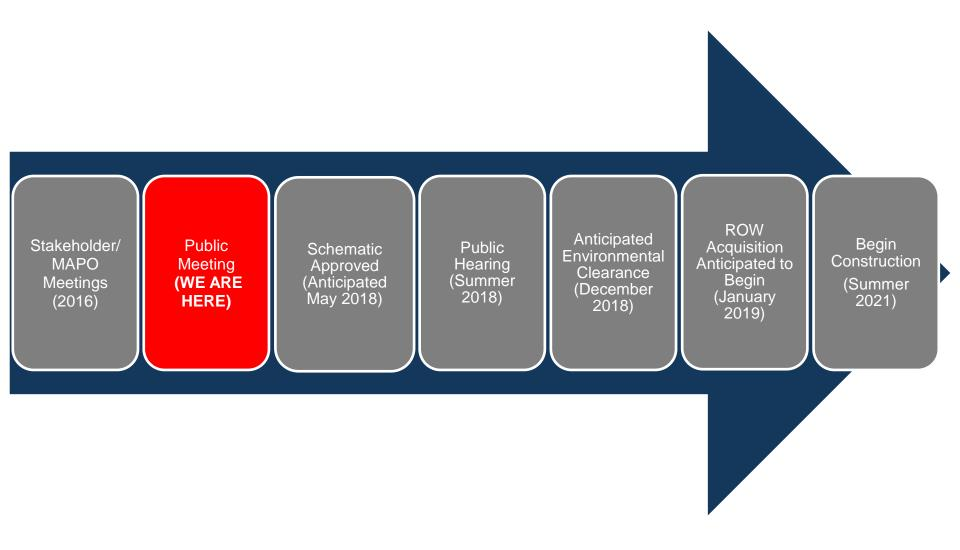


#### **Option 2: Reverse T Grand Avenue intersects Gaston/Garland**











#### TxDOT Project Manager Travis Owens, P.E. Texas Department of Transportation 4777 E Highway 80 Mesquite, Texas 75150-6643 Phone: (214) 320-6625 Email: travis.owens@txdot.gov

#### **TxDOT Deputy Project Manager**

Charles Tapp, P.E., CFM Texas Department of Transportation 4777 E Highway 80 Mesquite, Texas 75150-6643 Phone: (214) 320-6252 Email: <u>charles.tapp@txdot.gov</u>

### TxDOT Public Information Officer Michelle Raglon

Texas Department of Transportation 4777 E Highway 80 Mesquite, Texas 75150-6643 Phone: (214) 320-4483 Email: <u>michelle.raglon@txdot.gov</u>